



## Easement Location Diagram - ADL 230998 Jim Lake Overlook Trail

Description
Location was gathered with a Garmin 650.

Datum Accuracy
WGS 84 +/- 17 Feet

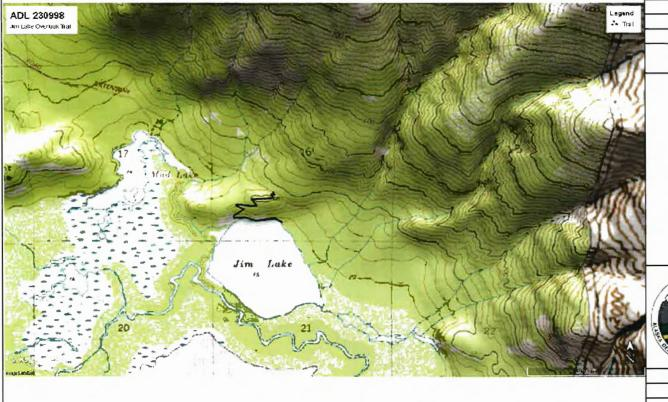
The SW ½ of Section 16, Township 17 North, Range 3
East, Seward Meridian.

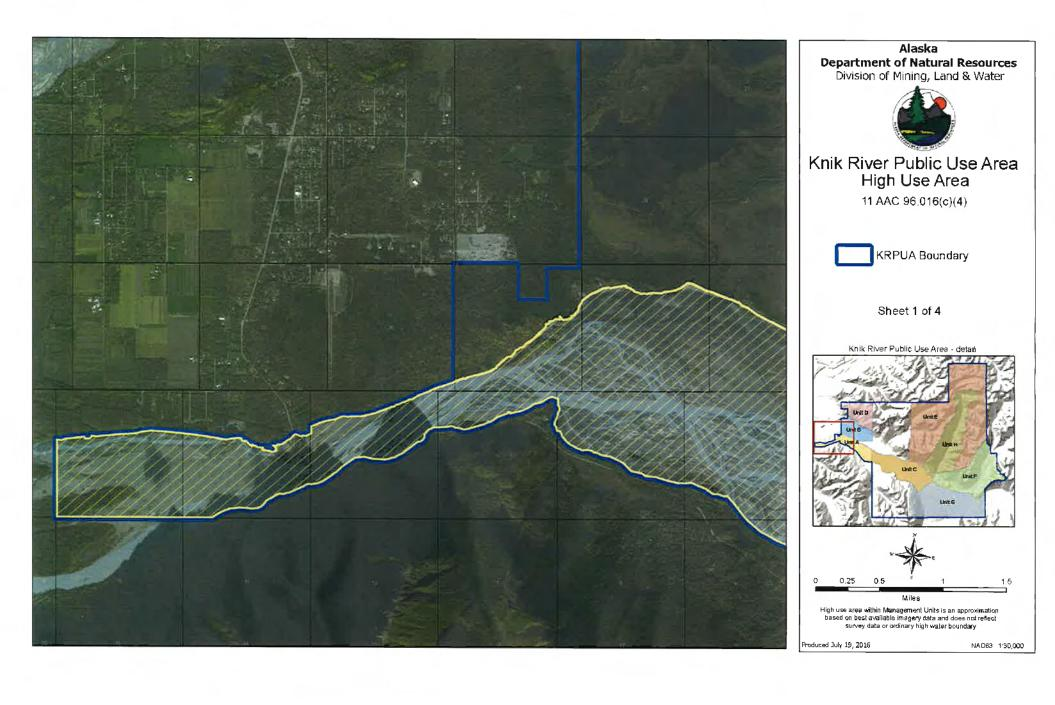
11 AAC 96.016(c)3(C)

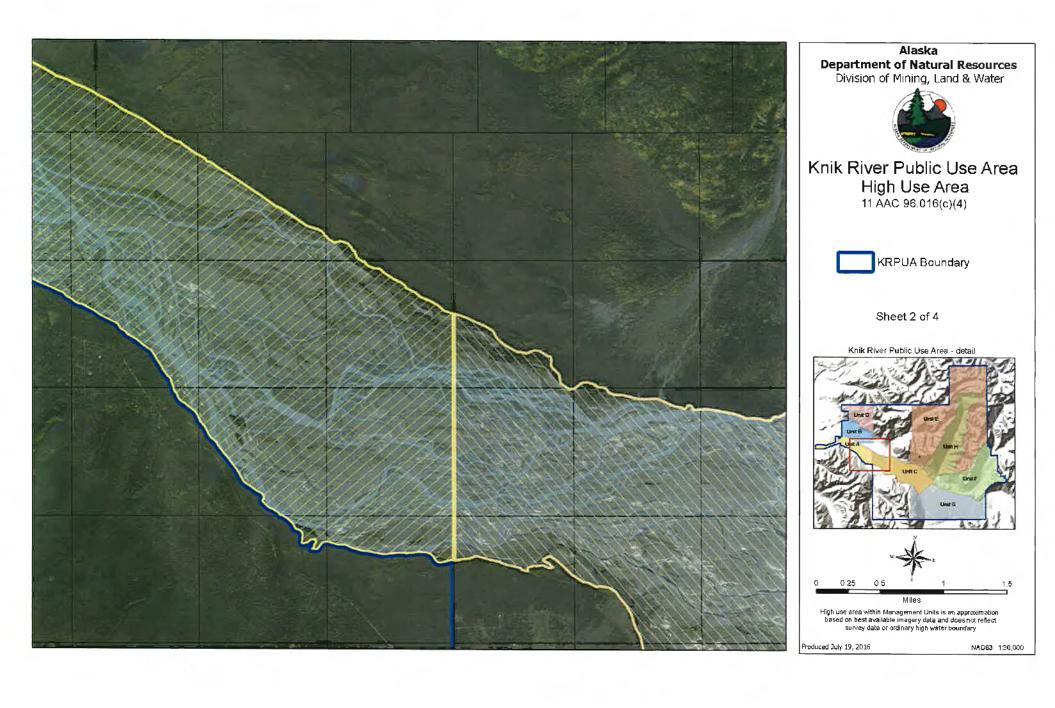


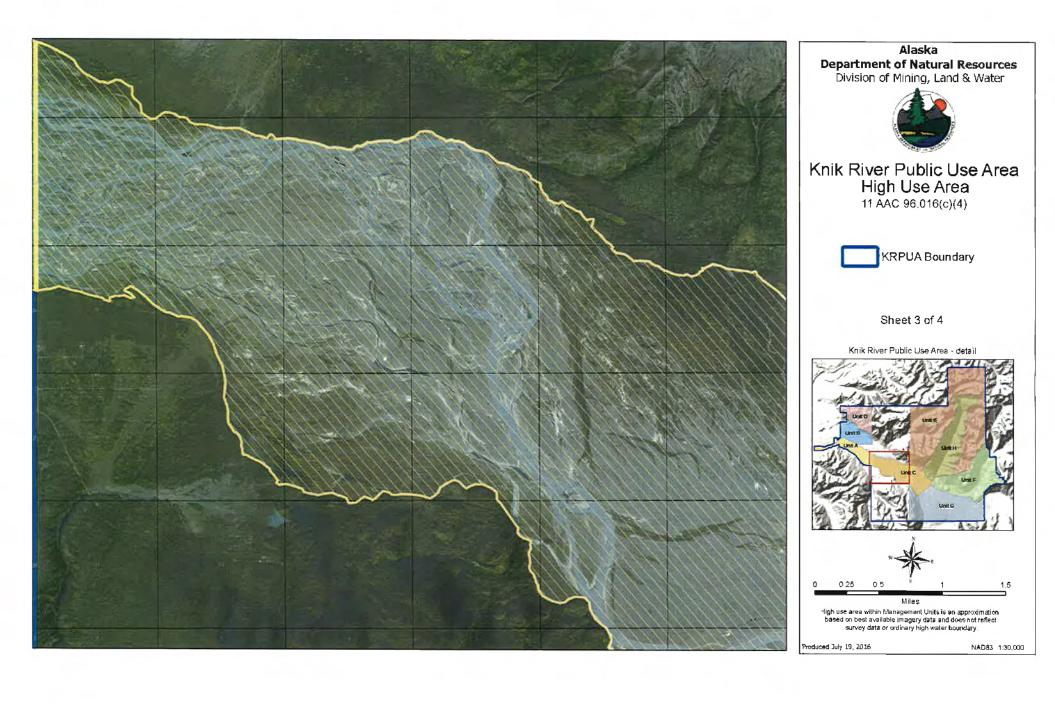
State of Alaska
Department of Natural Resources
Division of Mining, Land and Water
Anchorage, AK

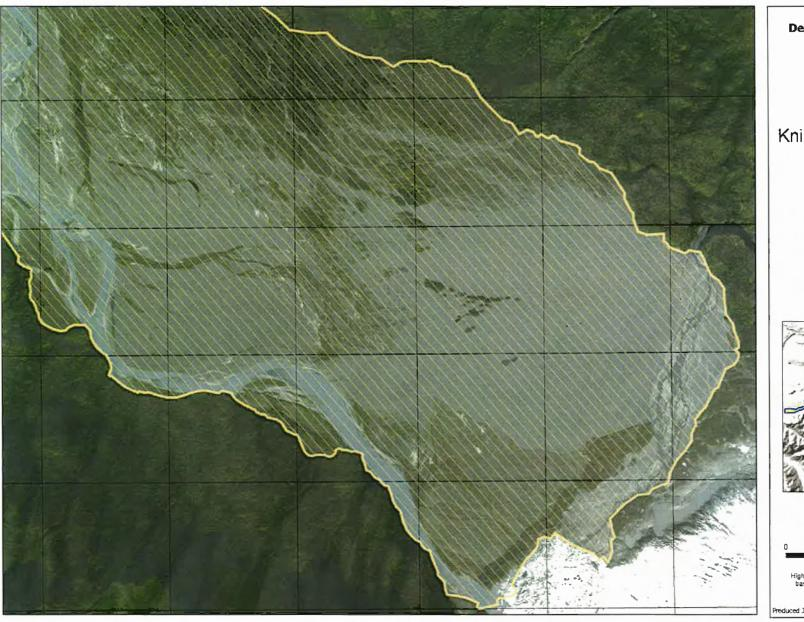
Date:	Approved:
11/30/2015	
Date:	Sheet:
	1 of 1
	11/30/2015











## Alaska

Department of Natural Resources Division of Mining, Land & Water



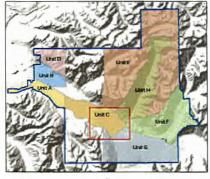
## Knik River Public Use Area High Use Area

11 AAC 96.016(c)(4)



Sheet 4 of 4

Knik River Public Use Area - detail





Miles

High use area within Management Units is an approximation based on best available imagery data and does not reflect survey data or ordinary high water boundary.

Produced July 19, 2016

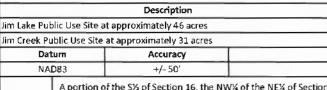
NAD83 1:30,000



ADL 232316

Public Use Sites

## Easement Location Diagram - ADL 232316 Public Use Sites



MTR

A portion of the S½ of Section 16, the NW¼ of the NE¼ of Section 21, and the NE¼ of Section 28, of Township 17 North, Range 3 East, Seward Meridian, within the Palmer Recording District.

11 AAC 96.016(c)(11)(B)



State of Alaska
Department of Natural Resources
Division of Mining, Land and Water
Anchorage, AK

Drawn By:	Date:	Approved:
	11/30/2015	
	Date:	Sheet:
		1 of 1