

BP Exploration (Alaska) Inc. 900 East Benson Boulevard P.O. Box 196612 Anchorage, Alaska 99519-6612

August 7, 2017

DOG Permitting
Alaska Department of Natural Resources
Division of Oil and Gas
550 W. 7th Ave., Suite 800
Anchorage, Alaska 99501-3577

Amendment to Unit Plan of Operations LO/NS 69-026 H Pad Expansion for Drilling Rig Access

DOG Permitting:

BP Exploration (Alaska) Inc. (BPXA) proposes to place gravel fill into Waters of the United States (US) to expand the pad at H Pad, located in the Western Operating Area (WOA) of the Prudhoe Bay Unit (PBU). In support of this request, enclosed you will find the following:

- Project Description/Plan of Operations
- State of Alaska ADNR/DOG Lease/Unit Plan of Operations Application including project figures

Please note that this project is not mentioned in the Unit Plan of Development (POD), as the POD covers reservoir development activities, not routine operations and maintenance activities. If you have any questions or require additional information, please contact Pauline Ruddy at (907) 564-5328, Pauline.Ruddy@bp.com or Jennifer Collins at (907) 564-5524, Jennifer.Collins@bp.com.

Sincerely,

Abigail Warren, Coiled Tubing Drilling Superintendent

BP Exploration (Alaska) Inc

Attachments

Project Description/Plan of Operations WOA Pad Expansions – H Pad Project Description

BP Exploration (Alaska) Inc. (BPXA) proposes to place gravel fill into Waters of the United States (US) to expand H Pad, located in the Western Operating Area (WOA) of the Prudhoe Bay Unit (PBU).

Purpose

The purpose of this project is to provide the necessary access for safely maneuvering larger drilling rigs to access existing wells on the drilling pad. The expansion is necessary to maintain on-going oil and gas production. The gravel pad expansion will result in a minor deviation in the structure's original configuration and is necessary to accommodate new drilling rigs (new well drilling methods) currently being used in the Prudhoe Bay Unit. The proposed fill area accounts for maximum acreage and fill volume to reach each well currently located at H Pad. BPXA will avoid and minimize fill into Waters of the US by only completing pad expansions on a well by well incremental basis.

Scope of Proposed Activities

The project scope will consist of the following:

- Gravel will be placed over tundra, at incremental amounts only as necessary, up to approximately 0.5 acres of Waters of the US.
- Up to approximately 7,400 total cubic yards of gravel from permitted sources will be used for the pad expansion.
- Equipment will work from the existing pad and will consist of wheel loaders, dump trucks, and road graders.

Schedule

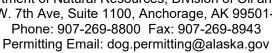
The project is scheduled to begin in December 2017 and conclude in December 2022.



UNIT PLAN OF OPERATIONS AMENDMENT APPLICATION

State of Alaska

Department of Natural Resources, Division of Oil and Gas 550 W. 7th Ave, Suite 1100, Anchorage, AK 99501-3563





SECTION I: APPLICANT INFORMATION				
1. Applicant	2. Applicant Contact:			
Name: BP Exploration (Alaska) Inc. Mailing Address: P.O. Box 196612 City: Anchorage	Name: Abigail Warren Title: CTD Superintendent			
State: AK Zip Code: 99519-6612 Phone: See Applicant Contact Fax: 907-564-5020	Mailing Address: P.O. Box 196612 City: Anchorage State: AK Zip Code: 99519-6612			
Email: See Applicant Contact	Phone: (907) 564-5720 Fax: 907-564-5020 Email: Abigail.Warren@bp.com			
3. Unit Name Prudhoe Bay Unit				
4. Unit Operator Contact:				
Name: Abigail Warren Mailing Address: P.O. Box 196612 City: Anchorage State: Phone: (907) 564-5720 Fax: 907-564-5020 Email: Describe the relationship between the Unit Operator and the Ap	Abigail.Warren@bp.com			
SECTION II: 3RD PARTY INFORMATION	SECTION III: APPLICATION DATE AND NUMBER			
3rd Party Company Name: N/A First Name: Last Name: Title: Mailing Address: City: State: Zip Code:	1. Application Date (Office Use Only):			
City: State: Zip Code: Phone: Fax: Email: Describe the affiliation to the Applicant:	Application Number: Enter number of the Unit Plan of Operations that needs to be amended. 69-026			
SECTION IV: PROJE	ECT INFORMATION			
1. Project Name: WOA Pad Expansions - H Pad				
2. Proposed Start Date: 12/1/2017				
3. Project Description:				
Is activity discussed in the approved Plan of Development on file with t	the Division's Units Section? ☐ Yes ✓ No			
Describe what and where:				
BP Exploration (Alaska) Inc. (BPXA) proposes to place gravel fill into Waters of the United States (US) to expand H Pad, located in the Western Operating Area (WOA) of the Prudhoe Bay Unit (PBU).				
The purpose of this project is to provide the necessary access for safely maneuvering larger drilling rigs to access existing wells on the drilling pad. The expansion is necessary to maintain on-going oil and gas production. Expansions using ice pads will be the preferred method to provide drilling rig access and utilized whenever possible. However, due to the specific requirements of the drilling rig schedule and the limited off road travel season, some well work will need to be completed when ice pads are not an option. The gravel pad expansion will result in a minor deviation in the structure's original configuration and is necessary to accommodate new drilling rigs (new well drilling methods) currently being used in the Prudhoe Bay Unit. The proposed fill area accounts for maximum acreage and fill volume to reach each well currently located at H Pad. BPXA will avoid and minimize fill into Waters of the US by only completing pad expansions on a well by well incremental basis. The project scope will consist of the following:				

- Gravel will be placed over 0.5 acres of tundra at H Pad.
 Approximately 7,400 cubic yards of gravel from permitted sources will be used for the H Pad expansion.
 Equipment will work from the existing pad and will consist of wheel loaders, dump trucks, and road graders

SECTION V: LAND STATUS				
1. State Mineral Estate:				
Are supplemental pages for land status included in Appendix C? ☐ Yes ✓ No				
Affected ADL: 028284 Date Effective: 9/1/1965 Date Assigned:				
Oil And Gas Lessee(s): BP Exploration (Alask	(a) Inc.			
Surface Ownership: State of Alaska	Surface Ownership: State of Alaska			
Do you have, or anticipate having an Access Agreement: No				
Special Use Lands: N/A	Special Use Lands: N/A			
Jointly Managed Lands: N/A				
Other Considerations: N/A				
Project Components	Meridian, Township, Range, And Section(s)	GPS Coordinates		
H Pad Gravel Expansion	Umiat, T11N, R13E, Section 21	Lat: 70.296522		
		Long -148.843060		
		Lat: Long		
		Lat:		
		Long		
2. State of Alaska Surface Lands:				
Are supplemental pages for land status include	ed in Appendix C? ☐ Yes ☑ No			
Oil And Gas Mineral Estate Owner: N/A Access Authorization(s): Special Use Lands: Jointly Managed Lands: Other Considerations:				
Project Components	Meridian, Township, Range, And Section(s)	GPS Coordinates		
3. Private Lands:				
Are supplemental pages for land status included in Appendix C? ☐ Yes ✓ No				
Oil And Gas Mineral Estate Owner: N/A Surface Ownership And Access Agreement(s): Special Use Lands: Jointly Managed Lands: Other Considerations:				
Project Components	Meridian, Township, Range, And Section(s)	GPS Coordinates		

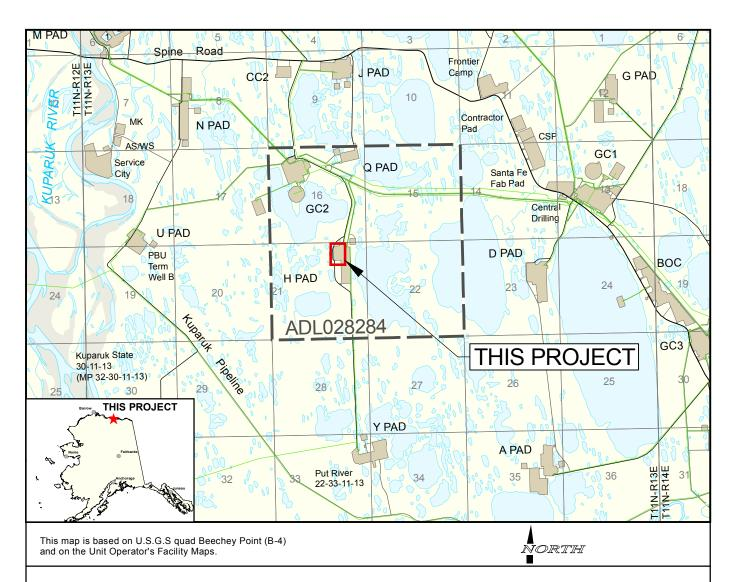
SECTION VI: SEQUENCE AND SCHEDULE OF OPERATIONS					
Project Milestone #	Project Milestone	Proposed Start Date	Proposed End Date		
1.	Place 7,400 cubic yards of gravel over 0.5 acres of tundra at H Pad	12/1/2017	11/30/2022		
2.					
3.					
4.					
5.					
6.					
7.					
8.					
9.					
10.					

			ISE REQUIREMENT	8
	sed operations, including		•	
Gravel will be placed of be used for the H Pad		t H Pad. Approxima	tely 7,400 cubic yard	s of gravel from permitted sources will
2. Describe the propos	sed operations, including	the location and des	sign, of Buildings:	
N/A				
3. Describe the propos	sed operations, including	the location and des	sign, of Fuel and Haz	ardous Substances:
N/A				
4. Describe the propos	sed operations, including	the location and des	sign, of Solid Waste S	Sites:
N/A				
5. Describe the propos	sed operations, including	the location and des	sign, of Water Supplie	es:
N/A				
6. Describe the propos	sed operations, including	the location and dea	sign, of Utilities:	
N/A				
7. Describe the propos	sed operations, including	the location and des	sign, of Material Sites	S:
N/A				
	sed operations, including	the location and de	sign, of Roads:	
N/A			f About	
	sed operations, including	the location and des	sign, of Airstrips:	
N/A				
	osed operations, including			
Gravel will be placed on the H Pad		t H Pad. Approxima	tely 7,400 cubic yard	s of gravel from permitted sources will
11. If another permit(s	· · ·	•		, provide the following information:
Agency	Permit Type	Permit Number	Application Status	, , , ,
US Army Corps of En		In process	'	None
North Slope Borough	Development Pernit	In process	In process	None

		SECTION VIII: RE	HABILITATION PLAN	
1. Propo	sed Level of Infrastruct	ure, Facilities and Equipmen	t Removal:	
No chan	ge to original plan.			
	ription of Restoration an urces:	d Rehabilitation Activities for	Vegetation, Habitat, Impacted Wildlife, an	d Other Applicable
No chan	ge to original plan.			
	SECTION IX: O	PERATING PROCEDURES	DESIGNED TO MINIMIZE ADVERSE EF	FECTS
	e operating procedures se area and adjacent are		nize adverse effects on other natural resou	rces and other uses of
Fish and	Wildlife Habitats:	N/A		
Historic	and Archeological Sites	N/A		
Public U	se Areas:	N/A		
		SECTION X: GL	OSSARY OF TERMS	
Term #	Term		Term Definition	
1.				
2.				
3.				
4.				
5.				
6.				
7.				
8.				
9.				
10.				
		SECTION XI: (CONFIDENTIALITY	
AS 38.	05.035(a)(8).	ests that each page/section o	f this application marked confidential be he	eld confidental under
APPLIC	CANT CONTACT:			
		Abigail Warren	CTD Superintendent	7/26/2017
Signature Name Title D			Date	

	DEN	נוחוי	(A:	$N_{I} \wedge$	DC
AF		adi/	\ A.	IVI	160

See attached figures.



PROJECT LOCATION:

PRUDHOE BAY UNIT - H PAD

NAD83

LAT. = 70° 17' 47.479" / DD 70.296522 LONG. = -148° 50' 35.017" / DD -148.843060

ALASKA STATE PLANE ZONE 4, NAD83

X = 1,783,279.23 FEET Y = 5,959,233.99 FEET

SEC. 21 T11N, R13E UMIAT M.

ADL# 028284

DATUM: MEAN SEA LEVEL

PURPOSE: GRAVEL EXPANSION

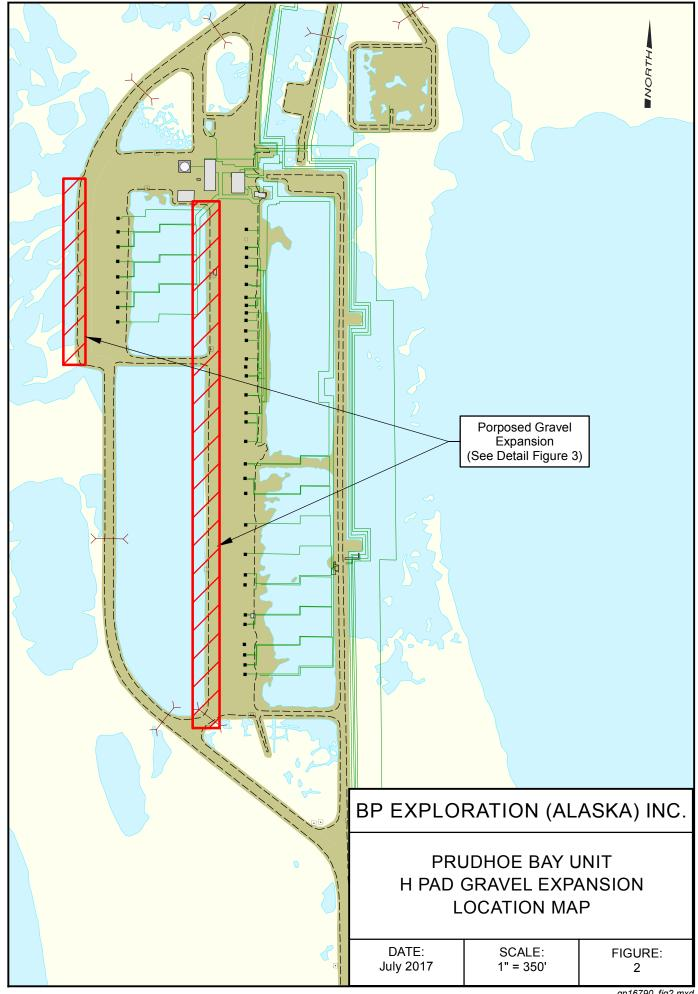
ADJACENT PROPERTY OWNER:

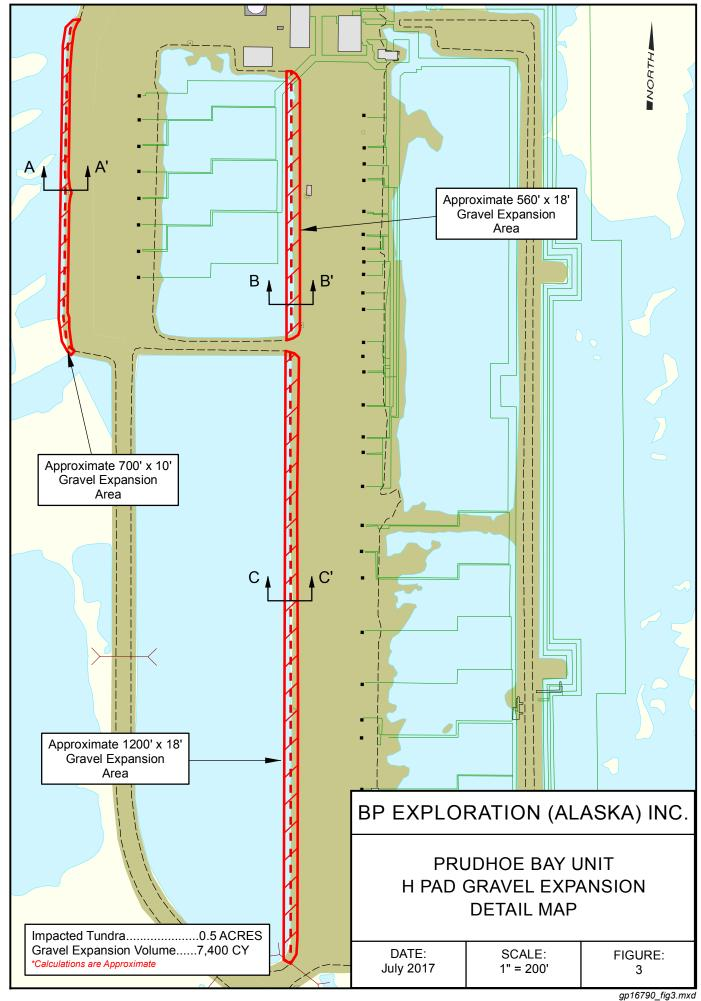
STATE OF ALASKA

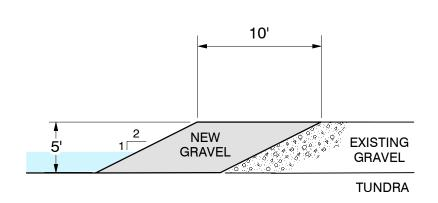
BP EXPLORATION (ALASKA) INC.

PRUDHOE BAY UNIT H PAD GRAVEL EXPANSION VICINITY MAP

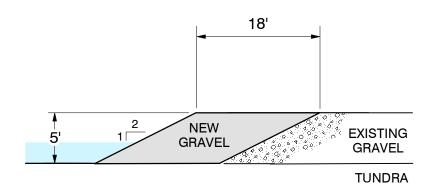
DATE: SCALE: FIGURE: July 2017 1" = 1 Mile 1



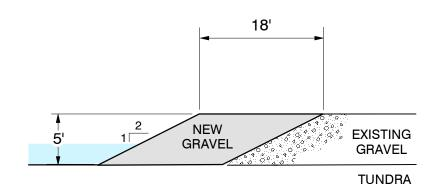




GRAVEL EXPANSION A-A'



GRAVEL EXPANSION B-B'



GRAVEL EXPANSION C-C'

PRUDHOE BAY UNIT H PAD GRAVEL EXPANSION CROSS SECTIONS DATE: July 2017 SCALE: NOT TO SCALE 4

ALL DIMENSIONS ARE APPROXIMATE